
" \$1%&\$ ž %!! \$&

The transport system uses a card cal

WELCOME

TO THE TRANSPORT GUIDE






" \$1%&\$ ž %!! \$&


METROS

- Number & color-coded: 1 to 14 (+ 2 'bis' lines)
- Various train types: some are automated and the doors will open for you, but some you will have to push a button or pull a lever
- Listen for announcements, look at the platform walls for the station names, some trains have light-up maps
- Don't panic if you realize you're going the wrong direction, get off at the next stop and switch sides, you won't have to pay again
- KEEP THE TICKET! Workers randomly check them and if you don't have it, it's a 50€ fine



" \$176&\$ ž %! \$&


BUSE \$ \$



PARIS TRANSPORT

TRAINS





GO FURTHER!

Paris is great, but don't stop there! France is home to the second-largest European railway network, so you might as well take advantage of it. Trains are a relaxing and convenient way to travel, and they're eco-friendly so you can travel the world while helping to preserve it!

Bonus, with the Imagine R card, you can use the TER - check out the information in the right panel on this



PARIS TRANSPORT

TRAINS

Booking Tickets

À Ó

WHERE CAN TRAINS TAKE YOU?

Paris plays host to 7 large train st'

ARPORT GUIDE

Ó

RER Line B connects CDG with the northern and & C

- DO NOT lose your train ticket, you will need it to exit the station

- RER Line B connects all the way to the OrlyVal, so if you need to transfer to the other airport, this is a convenient way to do so

CHARLES DE GAULLE

HOW-TO GUIDE

OH THE OPTIONS

CDG is Paris' largest airport. The upside of this is there are many options to get between CDG and the Paris city center.

Consider your options based on your amount of luggage, the time of day (traffic hours), cost, and length of time in transport.

Click here to see a map of the public transport options

BEAUVAIS IS IT TOO FAR? NOPE. BVA is the most diffi.